rne **NYSTROM**

Map Champ Atlas

Student Activities

Contents

Part

Teacher's Guide

Introduction Literature Links Class Record Copymaster Atlas Activities with Answers in Place



Copymasters for Atlas Activities

Map Portfolio Cover

- Using Your Map Champ Atlas
- 2 What different kinds of communities are there? 3
- What kinds of places make up a community? 4
- How do communities make the goods we use?
- 5 What view does a map show?
- How are colors used as map symbols? 6
- 7 How do maps show natural features?
- How do maps show cultural features? 8
- 9 What is a globe?
- 10 How are maps and globes different?
- Which are continents and which are countries? 11
- Which places have seasons? 12
- 13 How do people use natural resources?
- 14 Where in the world is the United States?
- 15 Can you find your state?
- 16 What are the branches of our government?
- How has transportation changed in our country? 17
- 18 How do people use the land?
- What is it like to live in North America? 19 20
- What is it like to live in South America? 21
- What is it like to live in Africa?
- 22 What is it like to live in Europe?
- What is it like to live in Asia? 23
- 24 What is it like to live in Australia? 25 Does anyone really live in Antarctica?
- What have you learned? 26



Name		 	
Date _			

What different kinds of communities are there?

2

Turn to pages 4–5 in your Map Champ Atlas. Each picture shows a different kind of community. Look at each picture and read its caption. Then complete the sentences below.

- 1. A _____ community is located near a large city.
 - 2. Most land in a _____ community is used for farming.
 - 3. A ______ is a small community.

 Some are located far from a city.
 - **4.** Large cities are _____ communities.

Read the captions again. Then, circle **T** if a statement below is true. Circle **F** if it is false.

- **5.** A rural community is located in the country.
- **6.** A town is larger than a city.
- **7.** A city is a community where people live and work.
- **8.** A town is always located close to a large city.



Sample from: 'The Nystrom Map Champ Atlas: Student Activities' Product code: NYS0026 Available for purchase at www.nystromeducation.com or www.socialstudies.com								
Name								
Date								
Now look at pages 52–53.	each	the Glossary to help you fill in the blanks below. Find word in the Glossary. Then complete the sentences. Cities are one kind of urban community.						
	10.	Urban is a word used to describe cities and ———————————————————————————————————						
If you have time	☆	Look at pages 4–5 again. Find the picture that is most like your community. Write the letter of the picture below. Explain one way the place where you live is similar to the picture you chose.						



Name _____



Date _____

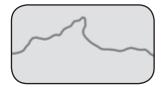
ATLAS ACTIVITIES




How do maps show natural features?



Write the name of the natural feature under the box that shows its symbol.



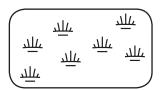
1.



•



2.



5.



3.

Look at map E, Major Mountain Ranges of the United States. Name the two longest mountain ranges in the United States.


6. _____



Name			

Date _____

7



Look at the Glossary. Then fill in the Onext to the word that fits the definition.

- **7.** A place that is soaked or covered with shallow water.
 - wetland
- desert
- mountain
- **8.** Part of the earth that is taller than the land around it
 - wetland
- desert
- mountain
- **9.** Dry region with few plants and little rain
 - wetland
- O desert
- mountain

There are many different kinds of wetland. Find the word wetland in the Glossary.

- **10.** Write two kinds on wetland on the lines below.



- ☼ Draw a map that includes at least two of the natural features you have learned. It can be of your own community, of a place you have visited, or of an imaginary place.
- ☼ On the map of the United States on pages 30–31, find an example of each type of natural feature shown on pages 14–15.

